FROM YOUR SHIRE

Shire of CARNARVON catch a taste of the great life

EDITION 60 - SEPTEMBER 2022



IN THIS ISSUE

From Your Shire President

From the Council Meeting

Shire News

Ranger News

Community

What's on at the Movies

Kids Corner

Chill Out Corner

NEXT COUNCIL MEETING

Tuesday 27 September 202 Council Chambers Stuart Street, Carnarvon commencing at 1.00pm

SHIRE PRESIDENT

Cr Eddie Smith

COUNCILLORS

TOWN WARD

Cr Luke Vandeleur Cr Luke Skender Cr Alexander Fullartor Cr Tom Langley

PLANTATION WARD

Cr Marco Ferreirinh

CORAL BAY WARD

Cr Adam Cottre

GASCOYNE/MINILYA WARD

Cr Burke Maslen

CONTACT US
Francis Street
PO Box 459
Carnarvon WA 6701
Phone (08) 9941 0000
Email: shire@carnarvon.wa.gov.au

The Shire of Carnarvon acknowledges the Yinggarda people as the Traditional Custodians of this land which we work and live on. We pay our respects to their Elders past, present and future and extend this respect to all Aboriginal people and their ongoing connection to this Country.



EDITION 60 - SEPTEMBER 2022





SHIRE PRESIDENT'S MANTRA

Stabilise our financial position Improve our town and surrounds amenity Fix what we got!

President Eddie Smith

Meet the Shire Dresident

Do you have a Shire issue that you wish to discuss or may have a great idea for Carnarvon? The Shire President extends an invitation to members of the public to meet with him to discuss your issues or ideas. Please note that these meetings will be by appointment only. The Shire President will be available every Friday between the hours of 9.00am to 12 noon. If you would like to catch up with the Shire President please contact Dannielle Hill at the Shire Offices on 99410050 or by email at hill.d@carnarvon.wa.gov.au

The Shire President looks forward to meeting with you.



YOUR COUNCILLORS

(L-R Back) Cr Tom Langley; Cr Marco Ferreirinha; Cr Luke Skender; Cr Alexander Fullarton; (L-R Front) Cr Luke Vandeleur; President Eddie Smith; Cr Burke Maslen

DON'T EVER LET THE TRUTH GET IN

THE WAY OF A GOOD STORY!

TALK TO YOUR ELECTED MEMBERS

it has become apparent over recent months that there is still a lot of misinformation circulating within the community on various matters relating to the Shire and what is happening in our town. If you hear of something either in person or read on facebook that you are not sure about, please talk to your Councillors who will be able to alleviate your concerns and provide truthful facts or direct you to someone in the Shire who will be able to assist. You can also contact the Shire direct on 9941 0000 or email shire@carnarvon.wa.gov.au. Your request will be logged and a response provided by a Council Officer.

While Councillors represent their wards and constituents,, together with the Shire President and Executive Leadership Team, they are responsible for the whole of the Shire of Carnarvon. Individual Councillors, including the Shire President, cannot make decisions as individuals. The Council does not have any delivery or executive functions but relies on the decisions of most of the group, which provides direction for the Chief Executive Officer to implement.

Council makes decisions about strategy, policy, and budget priorities. They do not make decisions at an operational level and therefore if you have a request/complaint please direct them to shire@carnarvon.wa.gov.au

From the Council Meeting

EEDITION 60 SESEPTEMBER 2022



AMENDMENT TO BOUNDARIES OF SHIRE MANAGED CROWN RESERVES - CARNARVON FLOOD MITIGATION LEVEES AGREED TO

The Shire received a request from the Department of Planning, Lands and Heritage (DPLH), to revoke its management orders affecting the flood mitigation levees (reserves). It is intended that the reserves be managed by the Water Corporation, for the purposes of 'Flood Mitigation Levee' (or similar).

On 6 July 2022 a request was received from DPLH for the revocation of the Shire's management orders over portions of Crown Reserves 19144, 46623, 31896, 37127 and 19145. The tenure amendments are required to support the tenure rationalisation required to ensure appropriate management of the Carnarvon Flood Mitigation Levees into the future.

The levees were constructed in 2011 to protect the town and horticultural district from 1-in-100-year flooding events. The levees are currently located on various Crown land parcels including a pastoral lease, Crown reserves, dedicated road reserves and unallocated Crown land. The tenure rationalisation is critical to ensuring adequate management in in place for future flooding events within the Shire.

The care, control and management of reserves are governed under Section 46 of the Land Administration Act 1997 (LAA). Section 46 of the LAA allows for the Minister by order to place with any one person or jointly with more persons, the care, control and management of a reserve for the same purpose under s. 41 and for purposes ancillary or beneficial to that purpose; and may in that order subject that care, control and management to such conditions as the Minister specifies.

Council agreed to the request from the Department of Planning, Lands and Heritage to amend the boundaries of Reserves 19144, 46623, 31896, 37127 and 19145 by excising those portions that forms part of the existing levee system to be managed by the Water Corporation for the purposes of 'Flood Mitigation Levee'. The amendment of the reserves is logical, given that the Shire is not responsible for the maintenance of the levee system.



COUNCIL LAND SWAP WITH ST JOHN'S AMBULANCE

In 2017 the Ambulance Sub Centre for St John in Carnarvon moved from its old site at 5 Rushton St to a new site at 358 Robinson St, at which it had constructed a new Ambulance facility. The construction of the new Ambulance facility was funded by St John Carnarvon Sub Centre with assistance from the State of WA through Royalties for Regions and Lotterywest.

The old site is held by St John from the State as a Crown Grant in Trust (a form of tenure now known as conditional freehold) granted in the 1950s. The new site is held in freehold by the Shire of Carnarvon, but since 2013 has been leased to St John until 2033.

The proposal includes swapping the tenure at the two sites, so that the new site would be held by St John in conditional freehold from the State, and the old site would be held in freehold by the Shire of Carnarvon.

The old site includes buildings constructed by St John that could be of great use and/or value to the Shire and this proposal would enable those buildings to remain and be used for Shire, community purposes or to sell as a commercial property. In turn, St John would gain security of tenure over the new ambulance facility it has constructed at the new site.

The land swap proposal would enable the State to obtain a parcel of land of greater value than the current parcel (old site), and by the one-for-one swap would not increase the number of parcels subject to conditional freehold State-wide. The State would also thereby continue its long-standing support of the work of St John in Carnarvon by continuing to provide land from which St John can operate.

A business case was prepared for the proposal identifying opportunities, risks and benefits associated with this proposal. There are 2 options identified in the business case with option 2 being favoured by Council to acquire the property located at 5 Rushton Street.



From the Council Meeting

EDITION 60 - SEPTEMBER 2022



POLICY MANUAL REVIEWED

A formal review conducted by the Department of Local Government Sport and Cultural Industries (DLGSC) recommended that the Shire of Carnarvon to undertake a Governance Review. The Shire engaged Hammond Woodhouse Advisory to conduct an independent governance review in May 2021. The following is an extract of findings and recommendations from the Hammond Woodhouse report dated 2 June 2021 that relate to Council Policies.

Following the review, Council and senior staff attended a policy workshop to review the changes to ensure compliance with legislation and ensure they meet the requirements of the Shire of Carnarvon. This has resulted in this updated policy manual to inform decision making and provide clear guidelines for Council and employees.

In approving the Policy Manual, there were 2 policies that were excluded including -

- Policy No. ID003 (Grid Policy) –which requires further consultation with station owners; and
- Policy No. ID002 (Maintenance of Shire Roads, Station Access Roads and Station Airstrips) which requires further amendment in regard to the listing of the regional roads;

which will be re-presented to Council to consider at the September Council Meeting.

CARNARVON RACECOURSE ROAD UPDATE

At the Council Meeting, Cr Fullarton sought an update on the status regarding the progress towards the sealing of the Racecourse Road to the Carnarvon Golf Club.

It was advised that officers have sought quotations for the first step in the process which includes –

- 1.Making a formal crown land enquiry to the Department Planning, Lands and Heritage (DPLH);
- 2.Drafting a plan showing the proposed road reserve and balance of Lot 566
- 3. Advertising and gazettal requirements, correspondence with other affected authorities; and
- 4. Compliance with any other DPLH conditions must be made before any outcome is determined.

If successful, the portion of land required is subject to valuation and as such, Council will need a budget to purchase the land from the State.

COUNCIL APPLIES FOR REGIONAL ECONOMIC DEVELOPMENT GRANT FOR NEW WORKFORCE ACCOMMODATION

The recent opening of a competitive grant round has provided an opportunity for Council to consider making an application for funding for the construction of new workforceaccommodation. The proposed projectand its financial implications are outlined within this item. The itemrequests that Council resolves to endorse the submission of the application.

There are two main housing challenges being experienced not only in the Shire of Carnarvon, but across the Gascoyne region. These challenges include quality and quantity, particularly as it relates to the provision of workforce accommodation for workers from various government agencies. In the past 10 years, only 20 homes have been built in Carnarvon, rendering the median age of the housingstock at 50 years. The housing stock quality has implications on values and desirability of housing. Initial consultation with several government agencies and private business owners, including Department of Communities (as managers of the GROH program) and Horizon Power has identified that the lack of housingis limiting employment growth, therein creating resource strain that negatively impacts service provision, which has a further impact on population growth and associated development within the Shire.

Regional Economic Development (RED) grants are an annual competitive funding opportunity offered by the State Government and delivered locally through Regional Development Commissions. In 2022, the RED grant round opened in July and will consider contributing up to \$100,000 for individual projects, although up to \$250,000may be considered for applications that address the objectives and criteria to a very high.

The project proposal has achieved strong support from government agencies and private industry.

Council agreed to the funding application for a Regional Economic Development (RED) grant for funding of \$250,000 for the development of a two-dwelling development on Shire owned land in Parnaa View, Northwater Estate which includes with a maximum budget of \$1,250,000, consisting of the Shire's contribution of \$500,000 from Housing Reserves and borrowings of \$500,000 to leverage the \$250,000 of RED Grant funding.



STAT

Shire of

CARNARVON

catch a taste of the great life

EDITION 60 - SEPTEMBER 2022

STATE GOVERNMENT LISTENS TO THE SHIRE'S AND COMMUNITY CONCERNS



Hon Simone McGurk BA(Arts) BA(Comms) MLA Minister for Child Protection; Women's Interests; Prevention of Family and Domestic Violence; Community Services

New Intensive Family Support team in Carnarvon to enhance support for at-risk youth Wednesday, 31 August 2022

- The McGowan Government is delivering a new Intensive Family Support team in Carnarvon to help keep children safe at home
- The additional resourcing builds on existing service provision in the region and will focus on intensive, early intervention with at-risk children and families
- The new team will form part of a \$36.7 million State Government commitment to deliver and enhance child protection services
- New Community Youth Officer role to support delivery of Target 120 program in Carnarvon

The McGowan Government is set to deliver a child protection staffing boost for Carnarvon with the establishment of a new Intensive Family Support team.

The new team, comprising of 5.5 FTE positions, will deliver intensive support to local families whose children are at imminent risk of coming into the child protection system, or families who are working towards reunification. It aims to help children remain safely at home with their parents by providing counselling and in-home supports. The additional resourcing will build on existing service provision in the region and focus on intensive, early intervention with at-risk children and families.

There will also be a new Community Youth Officer role in Carnarvon to support delivery of the new Target 120 program in the region.

Target 120 helps create safer and more connected communities by tackling factors that increase chances of offending, including substance abuse, lack of housing, domestic violence, trauma, mental health issues and poor attendance at school.

The investment forms part of the McGowan Government's \$36.7 million commitment to deliver and enhance child protection services, including an additional 36 new child protection workers to bolster capacity on the frontline. The funding, announced in the 2022-23 State Budget, was packaged as part of a \$75 million boost to expand child protection supports and increase investment in early intervention programs.

The State Government's record investment in early intervention in child protection initiatives is helping to support historic reductions in the number of children in care.

Comments attributed to Child Protection Minister Simone McGurk:

"Child protection workers perform a critical role in supporting vulnerable children and families.

"The addition of an Intensive Family Support team in Carnarvon will have a significant impact on the local community and will help keep children safe at home where they belong.

"I am proud of the work the State Government is doing to reduce the number of children in care. In the past two reporting years, we have seen the first reductions in children in care for 25 years.

"The McGowan Government is committed to addressing the overrepresentation of Aboriginal children in care and our focus on early intervention is helping make progress to close the gap."

Minister's office - 6552 6600

EDITION 60 - SEPTEMBER 2022





KEEP AN EYE OUT FOR THE OCTOBER NEWSLETTER - OUT MONDAY 3 OCTOBER 2022

SUBSCRIBE TO THE NEWSLETTER

f you would like to receive the Shire

Newsletter electronically

please email

hill.d@carnarvon.wa.gov.au

and in the subject line notate

"Newsletter Subscribe"



COUNCIL MEETINGS NOW LIVE STREAMED

The Shire of Carnarvon Ordinary Council Meetings which are held monthly are now live streamed, so if you can't make it in person you can sit in the comfort of your home and watch the meeting. The meetings are livestreamed on Facebook, YouTube Channel, or Linkedin

Meetings go live at 1.00pm so don't be late.





SHIRE OF CARNARVON NOTICE OF INTENTION TO IMPOSE DIFFERENTIAL RATES

In accordance with Section 6.33 and 6.35 of the Local Government Act 1995, the Shire of Carnarvon hereby gives notice of its intention to impose differential rates and differential minimum rates on all rateable unimproved-valued (UV) properties and gross rental valued (GRV) commercial/industrial properties within its boundaries during the 2022/2023 financial year. The differential rates are imposed based on predominant land use as detailed below (all categories are included for comparison): -

LAND USE CATEGORY	PROPOSED RATE IN \$	PROPOSED MININUM
GRV Residential	11.7872 cents	\$1,228.00
GRV Special Use/Rural	11.7872 cents	\$1,228.00
GRV Commercial/Ind	10.9181 cents	\$1,228.00
UV Mining	25.9827 cents	\$ 450.00
UVC Pastoral	11.8312 cents	\$1,228.00
UV Intensive Hort	2.7126 cents	\$1,228.00

The figures stated above are to be sent for Ministerial Approval and are subject to consideration as part of Council's 2022/2023 Budget deliberation.

A document describing the objects and reasons for each proposed general and minimum rate may be inspected at, or obtained from, the Shire of Carnarvon Administration Office, 3 Francis Street Carnarvon between the hours of 9.00am and 4.00pm. Further queries can be directed to the CEO, Andrea Selvey, 08 9941 0000 or by email to selvey.a@carnarvon.wa.gov.au. Submissions regarding the proposed differential rates and minimums must be received by Thursday 22nd day of September 2022.



SHIRE OF CARNARVON WORKFORCE SHOWS STRONG GENDER EQUITY

Workplace data shows strong gender equity numbers in Shire workforce. A recent HR report shows that 50% of leadership roles within the Shire of Carnarvon are currently occupied by women. The national average for women in leadership positions in organisations is 34.5% according to the Workplace Gender Equality Agency, which places the Shire well above the national average for gender diversity.

In addition to strong gender equity numbers in the workplace, the Shire is also continuing to work towards building a more diverse and inclusive workplace, including enhancing the representation of Aboriginal and Torres Strait Islander employees and employees with disability.

Diversity is important to all organisations. In a local government setting, it is about having a workforce that reflects the community we serve. The Shire of Carnarvon is committed to delivering a workplace culture that builds respect, fosters inclusiveness and promotes diversity. To learn more about our workforce, please visit:

http://www.carnarvon.wa.gov.au/.../workplace-data.../88 If you have any questions about diversity and inclusion at the Shire of Carnarvon, you can contact us at shire@carnarvon.wa.gov.au

EDITION 60 - SEPTEMBER 2022



JOINT EFFORT TO PREPARE FOR UPCOMING FIRE SEASON

The Shire of Carnarvon recently met with relevant stakeholders to debrief the 2021/22 fire season and the Carnarvon complex fires. The meeting was an opportunity for all to collaborate and share discussion about what worked well, what could be done differently, and what needs to be improved moving forward.

The local pastoralists had a chance to express their opinions and contribute to the future planning of the area's fire response. The meeting was productive and collaborative, with many constructive suggestions and positive outcomes.

The Shire looks forward to working together with our pastoralist and stakeholders for the upcoming season. Thank you to all those who were able to attend in person and online.



WARD REVIEW WORKSHOP HELD IN CORAL BAY

As part of the Ward Review, the Shire of Carnarvon held a workshop in Coral Bay to consult with the residents. A discussion paper is available outlining the current situation and several alternative ward structures. Please visit the Shire of Carnarvon website to review Wards and Representation discussion -

papers: www.carnarvon.wa.gov.au/publicnotices/review-of-wards-and-representation/49





The Shire of Carnarvon will be implementing its first Reconciliation Action Plan over the next twelve months, after Council voted unanimously to formally endorse the plan on Tuesday.

The actions are grouped into 4 pillars under a theme of 'reflect' – relationships, respect, opportunities and governance – with goals and deliverables outlined for each. The plan was developed in partnership with Reconciliation Australia, Yinggarda Aboriginal Corporation, Nganhurra Thanardi Garrbu Aboriginal Corporation, and the local community. Prior to being presented to Council, the plan was submitted to Reconciliation Australia three times for feedback and received conditional endorsement on July 8.

Shire President Eddie Smith said Council is committed to reconciliation and forging strong connections with Traditional Owner groups and the local Aboriginal and Torres Strait Islander community.

"Council is taking an initial step on the journey to reconciliation by focusing on learning, promoting, and celebrating more about the world's oldest continuing cultures, and by building our cultural competency," said Cr Smith.

"We will continue to work with the Yinggarda people, as the traditional custodians of this land, and the wider community to make positive and meaning advancements through the actions and deliverables of this Reconciliation Action Plan," he added

The lands on which the Shire is situated is an area of great social, cultural, and spiritual importance to the Yinggarda and Baiyungu people, along with Thalanji, Thudgari, Malgana and Wadjarri peoples. According to the 2016 Census, 960 people identified as Aboriginal or Torres Strait Islander which represents 21.7% of the total overall local population.

EDITION 60 - SEPTEMBER 2022



YOUNG SCIENTISTS IN THE MAKING

The Shire of Carnarvon kicked off National Science Week commencing 15 August with a Slime Making session at the Mayu-Mia Youth Hub today. These ten inspiring scientists were fascinated with the experiment and created some funky-looking slime.

National Science Week is an annual celebration of science and technology that runs each year. The Shire of Carnarvon is proud to run a series of activities across our facilities to inspire our bright young minds.

During the week the scientists go to participate in slime making, at the youth hub and monochrome artwork, stories and craft and lego maze design/balloon powered cars at the Library and Art Gallery.

As a co-located public library and art gallery, the Shire facility provides regular STEAM (Science, Technology, Engineering, Arts, and Mathematics) programs and activities to support youth development and learning. These programs are offered throughout the year at the Maker's Hub, LEGO Club, Minecraft and Book Clubs.

Building with LEGO can teach kids critical skills without them even realizing they are learning! It can spark creativity, develop problem solving skills, and explore basic STEAM concepts (plus it's also a heap of fun!)

The 2022 school theme for National Science Week is 'Glass: More than meets the eye' and is based on the UN International Year of Glass.

National Science Week 2022 will ran from 13-21 August.



NOW HIRING!!

The following employment opportunities are currently available at the Shire of Carnarvon -

- Expressions of Interest General Service Officer (closes 31 December 2022)
- Expressions of Interest Community Service Team (closes 31 December 2022)
- Compliance Officer (closes 8 September 2022)
- People and Payroll Officer (closes 8 September 2022)

Visit the Shire of Carnarvon website at www.carnarvon.wa.gov.au for a full description and outline of the positions available.

REGIONAL ROAD UPDATE

Works continue to progress on our rural roads with minimal interruptions as follows -

August 2022

- Wandagee Road
- Carnarvon-Mullewa Road 71% Completed
- Doorawarrah Road
- North River Road Completed
- Oyster Creek Road Completed

September 2022

- Middalya Road
- Minilya-Lyndon Road (NWCH to Middalya) 15%
 Completed
- Callagiddy-Winderie Road
- Ella Valla Road
- Ella Valla Winderie Road
- Yalbalgo North Road (including Yalbalgo Access Road)
- Meeragoolia Road 45% Progress

Maintenance Grading Update

- Grading has now commenced in the area at the northeast end of Minilya-Lyndon Road (Lyndon-Towera, Lyndon-Minnie Creek and Minilya-Lyndon) after some unforeseen delays due to weather and breakdowns.
- Section of Quobba-Gnaraloo Road Completed
- Warroora East Road Completed
- Mia Mia, Bullara-Winning Road (Marilla access) and Winning roads - Completed
- Upcoming Hill Springs, Mardathuna, Manberry and Cooralya Roads.

EDITION 60 - SEPTEMBER 2022



EXCITING NEW DEVELOPMENT PROPOSED FOR OLD COURT HOUSE AND JUSTICE PRECINCT "THE PIER"

The Shire of Carnarvon has received a proposal from DG Corp for the use and development of the land at 85 Olivia Terrace, Carnarvon for a mixed-use development that includes permanent residential, short-term accommodation, hotel, office, commercial, retail and food & beverage premises. The development is fully funded by DG Corp.

Details of the proposal are available for inspection at the Shire of Carnarvon Administration Office, 3 Francis Street Carnarvon, and are also available on the Shire's website under the Town Planning section: "Currently Advertised Development Applications".

Artists Impression of the Proposed Development









EDITION 60 - SEPTEMBER 2022





SHIRE OF CARNARVON NOTICE OF ADOPTION - PUBLIC PLACES AND LOCAL GOVERNMENT PROPERTY AMENDMENT LOCAL LAW 2022

The above Local Law will come into effect on 6 September 2022.

The purpose of the local law is to amend the Shire of Carnarvon Public Places and Local Government Property Local Law 2021 to clarify its application to animals in or on local government property and to correct an incorrect reference to other legislation. The effect is that the Shire of Carnarvon Public Places and Local Government Property Local Law 2021 is amended.

The local law may be inspected, and copies obtained from the Shire office at 3 Francis Street, Carnarvon during normal office hours or viewed on the Shire website at www.carnarvon.wa.gov.au.

PLANNING AND DEVELOPMENT ACT 2005 NOTICE OF PUBLIC ADVERTISEMENT OF PLANNING PROPOSAL

The Shire of Carnarvon has received a proposal for the use and development of the land at 85 Olivia Terrace, Carnarvon for a mixed-use development that includes permanent residential, short-term accommodation, hotel, office, commercial, retail and food & beverage premises.

Details of the above proposal are available for inspection at the Shire of Carnarvon Administration Office, 3 Francis Street Carnarvon, and are also available on the Shire's website under the Town Planning section: "Currently Advertised Development Applications"

Comments on the proposal may be submitted to the Local Government in writing on or before 4:00 pm 14 September 2022.

If you have any questions, please contact the Shire of Carnarvon at (08) 9941 0000.

NOTIFICATION OF WORKS - REMOVAL OF COCONUT PALMS - CARNARVON FASCINE

Earlier this year, a mature coconut palm along the Fascine fell to the ground as a result of strong and sustained winds. This occurred in the vicinity of the Carnarvon Hotel on Olivia Terrace. Fortunately no property damage or injury occurred as a result of this incident.

As a result, an inspection of approximately 180 palms and trees along the Fascine was conducted by the Shire.

That inspection identified five (5) coconut palms at risk of similar failure in high winds.

In the interest of public safety, these palms unfortunately need to be removed.

To ensure retention of the tropical character of the Fascine, mature replacement palms will be replanted at each site. They will be approximately 4m in height and will need to be secured by bracing until their root systems fully establish.

Shire contractors will be carrying out this work in the near future. Appropriate signage and barriers will be in place during these works.

The public is requested to keep clear of any palm removal works along the Fascine and to please keep clear of the new palms and their supporting wires.

We apologise for any inconvenience this may cause.



EDITION 60 - SEPTEMBER 2022



REVIEW OF WARDS AND REPRESENTATION

The Shire of Carnarvon is conducting a review of its wards and representation and invites public participation in the review.

Ward boundaries and the number of offices of Councillor for each ward will be reviewed against the following five factors:

- Community of interest
- Physical and topographic features
- Demographic trends
- Economic factors
- Ratio of councillors to electors in the various wards.

A discussion paper is available outlining the current situation and several alternative ward structures. Please click here to review Wards and Representation discussion papers.

Public submissions on the Wards and Representation are invited from interested members of the community and other stakeholders.

Details on how to make a submission are as follows. Submissions can be made via:

- Post: PO Box 459, Carnarvon WA 6701
- Email: shire@carnarvon.wa.gov.au
- In person: 3 Francis Street, Carnarvon WA 6701

Submissions must be received no later than 12noon (WST) on Wednesday, 7 September 2022 and must be clearly marked Review of Wards and Representation – Submission.

Public information sessions were held in Carnarvon and Coral Bay on -

- Carnarvon, Council Chambers, Stuart Street on Thursday 11 August 2022, at 5.00pm; and
- Coral Bay, Monday 1 August 2022, at 5.00pm

Both sessions were live streamed via the Shire of Carnarvon Facebook page to allow for virtual participation.

For more information, please contact the Shire Chief Executive Officer, Andrea Selvey via email (selvey.a@carnarvon.wa.gov.au or phone 08 9941 0050.

TOWN BEACH IRRIGATION

Residents are advised that the Shire has experienced a significant wiring fault with its Town Beach irrigation system. Grassed areas in the vicinity of Town Beach normally irrigated with recycled water at night cannot currently be watered this way. Alternative manual irrigation may need to be utilised until the fault is rectified. Grass in these areas is likely to become brown however it will recover when normal irrigation is resumed. We are working to correct the fault and return the system to normal as soon as possible.

NINE MAJOR PROJECTS EXPECTED TO ADD SIGNIFICANT ECONOMIC GROWTH TO THE CARNARVON REGION

The Shire of Carnarvon has detailed 9 major projects, out of many others, planned for the Gascoyne region over the next 10 years in their latest economic report On The Horizon. With planned capital spending of over \$30 billion across several sectors – including energy, tourism, and horticulture – the projects will create an influx of job opportunities, drive tourism, and diversify the Shire's economic portfolio.

Projects planned for the energy sector are expected to bring over 8,000 construction and 3,000 operations jobs to the region. Plans include the Gnaraloo Green Energy initiative currently being investigated by Fortescue Future Industries which would develop a renewable energy generation hub with wind turbines, infill solar arrays, and nearby port facilities. The Green Hydrogen Project with Province Resources will supply renewable hydrogen to both export and domestic market.

Tourism initiatives outlined in the report include a \$40 million upgrade to the Ningaloo Reef Resort and an \$8.6 million accommodation village for resort workers in Coral Bay, and a phased development of accommodation units, caravan park, and camping ground at Babbage Island in Carnarvon with 332 accommodation sites total and resort-style facilities. All tourism projects are expected to create 450 construction jobs and a further 95 hospitality positions.

In addition to job creation and economic benefits, the 9 major projects are expected to attract new population to Carnarvon and surrounding areas. Current estimates have more than 800 workers and their families living within the Shire by 2029. There is expected to be further demand for infrastructure and social services to support the growth in population, including 55 additional childcare places, 6 schoolteachers, 350 dwellings, the addition of 26 flights between Perth and Carnarvon, 5 new hospital beds, 5 police officers, and one General Practitioner and one Nurse. The Shire will be calling on the State Government for support, including investments in housing, retail, and commercial developments.

STAT

EDITION 60 - SEPTEMBER 2022



WHAT DO I NEED A DEVELOPMENT APPROVAL FOR?

Development approval also known as Planning Approval is a legal document that allows for a use of a development on a particular piece of land. Development approval is required to ensure that any use or development of land within the Shire of Carnarvon complies with the Schemes, Residential Design Codes, Policies and other relevant legislation.

RESIDENTIAL DEVELOPMENT

- Construction of a single house, ancillary dwelling or outbuilding (or additions to these buildings) where a deemed-to-comply requirement of the Residential Design Codes is not met and a 'judgement of merit' is required). Note, a single house, ancillary accommodation or outbuilding that meets all relevant deemed-tocomply requirements of the R-Codes is exempt from development approval.
- Construction of or additions to grouped and multiple dwellings (e.g. units, townhouses, apartments,).
- Modification or demolition of a place that is listed on the State Register of Heritage Places, or Shire Heritage List, or where it is subject to an order under the Heritage of Western Australia Act 1990.



Development approval is required for the use of a residential home for a home-based business could include, though not limited to:

- Food such as jams, sauces, other condiments, cakes (no cream).
- Bed and breakfast one meal (breakfast) per day.
- Family day care food prepared in a residential kitchen for no more than six children
- Hairdressing
- Beauty therapy

Development approvals for home-based businesses may require approval from the Shire of Carnarvon's Environmental Health team.

SIGNAGE

All signage proposals within the Shire of Carnarvon require the submission of a development application.

Where applications comply with the requirements of this policy approval may be granted, subject to relevant conditions. New signage and advertising need to take into account existing signage and endeavour to remain in keeping with the character of the area.

Before applying for a Development Approval please see the checklist on Council's website for information required for both residential development and home based businesses.











STAT

Shire of CARNARVON catch a taste of the great life

EDITION 60 - SEPTEMBER 2022

DO YOU HAVE A REQUEST OR A COMPLAINT FOR COUNCIL?

The Shire of Carnarvon welcomes any feedback from the community be it a service request, a complaint or just a 'well done' on something that may have been achieved.

If you have a request be it footpath repairs, rubbish complaints, road repairs etc. it is asked that you direct your enquiry to the administration office located in Francis Street and fill out the Feedback Form as provided or alternatively email to **shire@carnarvon.wa.gov.au** only. These matters can then be recorded and directed to the relevant department whether it be an infrastructure. health, building or administration in a timely manner. Your request will then be followed up to ensure that a satisfactory outcome and response has been achieved.

IT IS REQUESTED THAT ANY COMPLAINT OR REQUEST NOT BE DIRECTED TO COUNCILLORS OR STAFF IN PERSON BUT TO THE SHIRE EMAIL ADDRESS MENTIONED ABOVE OR ON THE FEEDBACK FORM.

A Customer Service Form is available on Council's website for your convenience at www.carnarvon.wa.gov.au. The request can be emailed through to shire@carnarvon.wa.gov.au, mailed to PO Box 459. Carnarvon WA 6701 or handed in at the front counter.

Alternatively, these forms are available at the front counter of the Administration Building in Francis Street.

To note that over the last month we have received a number of requests and/or complaints, all of which have been answered within 5 working days with the more complex matters being followed up regularly until a satisfactory result has been achieved.

With the community's cooperation, we are able to log the request which gives us greater ability to track customer requests and improve our response.

Shire of Carnaryon CUSTOMER FEEDBACK FORM		васк	CARNARVON		
Please select one	of the following	options –			
		ease note that a sen ertaken by the Shire			for a service to be provi operations.
stan					ssatisfaction about the von or its employees. It
FEE	DBACK/RECOMMEN	NDATION		OTHER	
Response require	ed	YES		NO	(please circle)
f yes, how?	\bowtie)			
Date					
Name					70 700
Postal Address					STATE POSTCO
Contact Numbe	r/s				
Email	_				
	meren spece, pre	ase attach additio	er page;		
Signed				Date	
Signed		- 1	FICE USE ONL	= < \/ :	
Signed		- 1		= < \/ :	
Signed Received by: Receiving Officer		⊠) 4-	FDP	FCK	(please circle)
Signed Received by: Receiving Officer		⊠) 4-	FDP	FCK	The property
Signed Received by: Receiving Officer	570M	⊠) 4-	FDP	FCK	The property
Signed Received by: Receiving Officer	5TON	⊠) 4-	FDP	FCK	The property
Signed Received by: Receiving Officer	STOM SEL	⊠) 4-	FDP	FCK	The property
Signed Received by: Receiving Officer	STOM SEL	NER FE	FDP	FCK	The property



An initiative of the Small Business Development Corporation

SHIRE OF CARNARVON IS PROUD TO BE "SMALL BUSINESS FRIENDLY"

The Shire of Carnarvon is part of the Small Business Friendly Local Governments initiative making the commitment to the small business community of Carnarvon that the Shire are working towards better practice in engaging with the small businesses.

Resources for Small Business

There are numerous resources for small businesses available on the Small Business Development Corporation website - https://www.smallbusiness.wa.gov.au/blog/how-turn-your-business-idea-career

Shire Facilities

EDITION 60 - SEPTEMBER 2022



CARNARVON PUBLIC LIBRARY AND ART GALLERY OPERATING HOURS

Located 18 Egan Street Carnarvon

Monday

CLOSED

Tuesday - Friday

9.30am - 5.00pm

Saturday

9.30am - 12.30pm

Sundays & Public Holidays

CLOSED

Contact Details

(08) 9941 3727 Email library@carnarvon.wa.gov.au



CARNARVON VISITORS CENTRE

Cnr Robinson Street/Camel Lane Contact Details

(08)9941 1146 info@carnarvon.org•au

OPERATING HOURS APRIL - OCTOBER

Monday - Friday 9.00am - 5.00pm Saturday 9.00am - 12 noon Sunday

CLOSED

NOVEMBER - MARCH

Monday - Friday 9.00am - 3.00pm Saturday

CLOSED

Sunday

CLOSED

CARNARVON CIVIC CENTRE

For information relating to the hire of the Woolshed, contact the Visitors Centre on 99411146

CARNARVON AQUATIC CENTRE OPERATING HOURS

Monday - Friday 10.00am - 6.00pm

Saturday, Sunday & Public Holidays 10.00am - 5.00pm

Lap Swimming Only Monday, Wednesday & Friday 6.00am - 8.00am

Christmas Day and Good Friday

CLOSED

POOL SEASON

The pool opens late September/early October and closes in April

Contact (08) 9941 1415

For further details and fees please visit the Shire of Carnarvon website www.carnarvon.wa.gov.au/Community/Carnarvon/ Facilities/Canarvon Aquatic Centre

CARNARVON AIRPORT OPERATING HOURS

are determined by the REX flight schedule.
For flight information please contact REX on 13 17 13

Contact Details Airport

(08) 9941 1651

BROWNS RANGE WASTE DISPOSAL FACILITY OPERATING HOURS

Monday to Friday 7.00am - 4.00pm

Saturday CLOSED

Sunday 8.00am - 2.00pm

Closed Public Holidays

RUBBISH COLLECTION

Monday

Morgantown/Babbage Island

Tuesday

South Carnarvon

Wednesday

Brockman

Thursday

East Carnarvon/Kingsford/Browns Range

Friday

Plantations - North/South

FEES & CHARGES

for the Browns Range Waste Disposal Site can be viewed on Council's website

www.carnarvon.wa.gov.au/Council Budgets

Ranger News

EDITION 60 - SEPTEMBER 2022





BEACH RULES - DESIGNATED DOG EXERCISE AREAS

The designated dog exercise area runs from the car park on Pelican Point Road, just north of the public toilets, along the beach up to the One Mile Jetty. Dogs are not permitted on the beach at Pelican Point, south of this carpark.

Dogs may be exercised off leash as long as the owner has verbal control of their dog. If you can not control your dog or it does not come back to you when called, you must keep them on a lead to stop them harassing other beach users. An infringement of \$200 may be issued for a dog being uncontrolled in a public place.

Horses are permitted in this area each morning from 6am to 8am only. Outside of these times, a \$50 infringement may be issued.

Registered Road Vehicles are permitted on the beach and must not exceed 15km/hr. A \$50 infringement may be issued.

All **Off Road Vehicles** such as motorbikes, quads, all terrain vehicle, buggies etc, are NOT permitted at any time. Your vehicle may be seized and you may be issued with a \$250 infringement.

No Camping is permitted anywhere within the Shire of Carnarvon unless in an approved campground. A \$100 infringement may be issued to each person.

If you see someone in breach of these rules, you are encouraged to take photographs and report to the Carnarvon Rangers. Remember the beach is there for everyone to enjoy, so please respect each other.





NEED A RANGER?

If you have an urgent matter that needs a Ranger's attention such as snake handling or a dog attack, the Rangers can be contacted on 99410019

Please note that this is for urgent matters only and if the matter can wait until Monday, please call during normal office hours 8.00am to 5.00pm Monday to Friday.

Ranger News

EDITION 60 - SEPTEMBER 2022



SHIRE OF CARNARVON

DOG EXERCISE AREAS



How can lexercise my dog safely?

There are a number of areas throughout the Shire of Carnarvon where you can exercise your dog. This map shows the on and off leash areas, as well as the prohibited areas. Reserves within the Shire of Carnarvon are clearly sign posted.

Where can lexercise mydog?

The Shire of Carnarvon has designated many reserves called 'dog exercise areas'. In these areas your dog may run freely and below are a few helpful hints to help you avoid on-the-spot-fines:

- A person capable of controlling the dog must be near the dog at all times.
- Carry a leash so it can be quickly attached to gain control of the dog.
- · Remove any excreta left by the dog.
- The dog must not chase or harass any other person, animal or bird.



Excreta

Permitting your dog to excrete on a street, reserve, someone else's yard or other public place and failing to remove and adequately dispose of such excreta is an offence under the Shire of Carnarvon Local Laws relating to Dogs.

DOG EXERCISE - OFF LEASH AREAS

- Pelican Point
 Pelican point Road
 From the first beach access
 1km south Binning Road, to
 the ablution block carpark
 beach access. From 9am to
 6pm daily
- Town Oval
 Hill St and Egan Streets
- Hutchinson Park -Babbage Island Road
- Festival Grounds
 Bastion oval
 Premier Oval is prohibited
- Wise Park William Street
- Baxter Park
 Cleaver and West Street
 Prohibited along Fascine
 Foreshore
 And with children's
 playground
- Carey and McKenna Levy Area Carey and McKenna Streets

REMEMBER the dog must always be under effective control, so if you can't control your dog then keep it on a leash.

Other than the areas listed as dog exercise areas or prohibited areas, dogs must be on a leash at all times in a public place.

This is a requirement by law of the *Dog Act 1976*.

CORAL BAY

Dogs are required to be on a lead in all public areas within Coral Bay & Mauds Landing areas. No Dogs allowed on beaches (see DBCA for more information).

WHERE AM I NOT ALLOWED TO TAKE MY DOG?

You cannot take your dog to the following areas under the Dog Act 1976; unless it is an assistance animal under the Disabilities Act 2006:

- Public areas where there is a sporting, community or activity or event in progress or about to commence.
- Cemeteries
- Schools, college campuses
- Public Swimming Pools
- Children's Playgrounds
- Civic Centre and public buildings

EDITION 60 - SEPTEMBER 2022





What a great week we had visiting all Carnarvon schools along with author Steve Heron to celebrate CBCA Book Week 2022!







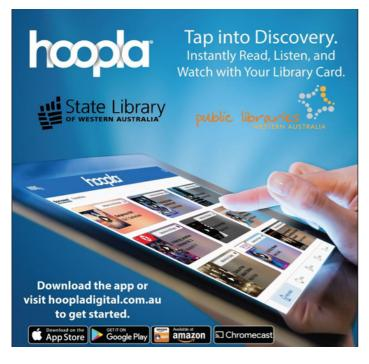






EDITION 60 - SEPTEMBER 2022





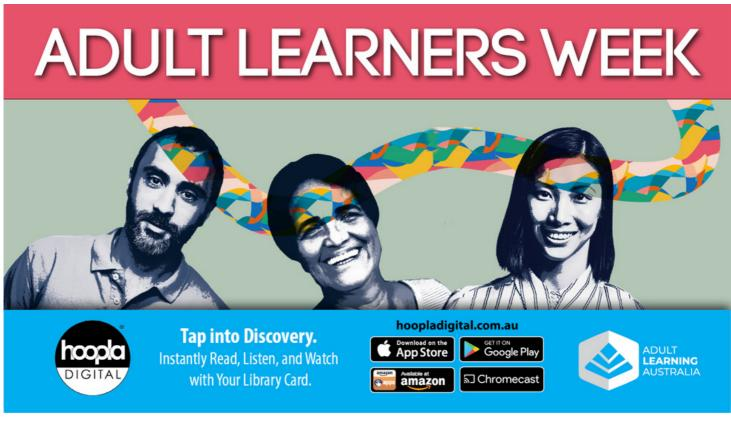
hoopla digital is here!

Your library card gives you free access to over 900,000 titles that you can borrow instantly, no wait, no fuss. Borrow up to 6 items per calendar month, including: eBooks; Audiobooks; Movies; TV; Music; Comics

Ready to get started?

All you need is a Library membership and you'll be ready to go!

https://www.hoopladigital.com.au/



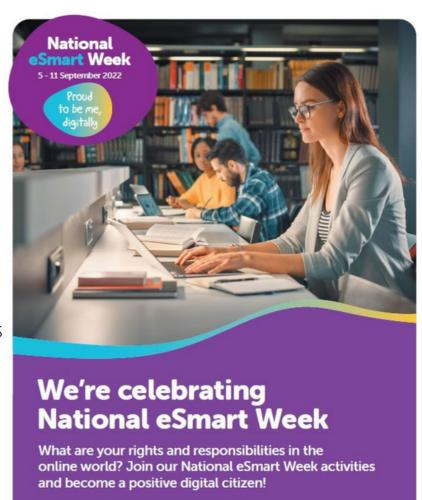
Adult Learners Week 1-8 Sept 2022 is an international celebration of lifelong and lifewide learning. During this week, you are asked to reflect on your own learning journey and investigate opportunities to "take the next step".

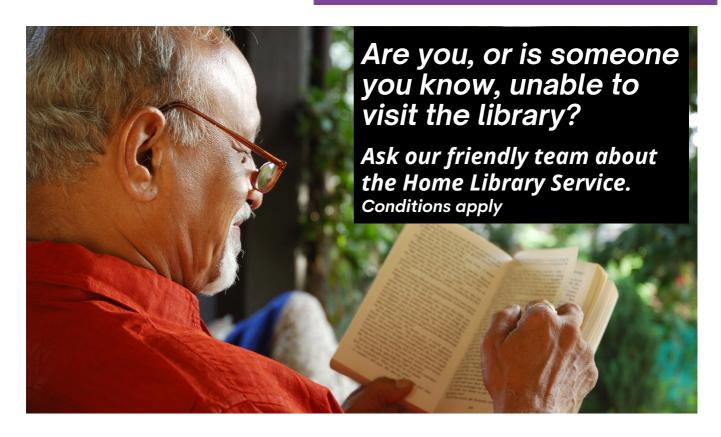
hoopla has some great e-resources to help you get started!

EDITION 60 - SEPTEMBER 2022



eSmart Week celebrations
help promote the smart, safe
and responsible use of digital
technology. Follow our FB page
to find out how you can monitor
and protect your digital
footprint. As an eSmart
accredited library, our team has
the skills to support library users
in promoting cybersafety while
online.





EDITION 60 - SEPTEMBER 2022



EXHIBITION OFFICIAL LAUNCH DEEP LIGHT: Illuminating the wrecks of Sydney and Kormoran









A wonderful time was had by over 100 guests who attended the Deep Light Official Launch on 13/08/2022.

A big thank you to Win Bentley for her delicious cakes and slices which were greatly appreciated along with our morning tea.



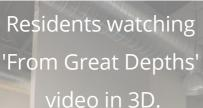
EDITION 60 - SEPTEMBER 2022



GNULLINGOO MIA

Art Gallery Visit

Eleven residents along with support staff visited the *Deep Light* exhibition on August 17















MEDIA STATEMENT

Social work students settling happily into Gnullingoo Mia placement 11 August, 2022

Social work students Maggie Leung and Ulani Ho from the University of Western Australia on rural placement with the WA Centre for Rural Health in Carnarvon tell us about their placement experience.

"The Carnarvon experience has been an adventure for us so far.

Being our first practical placement, it can be nerve-wracking to do a rural and remote placement. However, spending a week at the WA Centre for Rural Health in Geraldton was very helpful in preparing us for Carnarvon.

On commencing our placement at Gnullingoo Mia (GM) Residential Care in Carnarvon, the people we work with, staff, residents, and families have welcomed us, and we feel lucky to learn alongside them.

The thing we love the most about doing a placement in Carnarvon is how close the team is. We will be collaborating with other allied health students and the residents at GM. Having a multi-faceted team and community helps in catering for the needs of the residents.

We have come to Carnarvon at an ideal time and have had the privilege to experience NAIDOC Week. The rural placement has allowed us to integrate our learnings about Aboriginal ways of Knowing, Being and Doing into practice at GM and in the community. Incorporating culturally responsive ways of engagement is at the forefront of our work at GM.

Aged care is such a dynamic space where it is important to work alongside clients' families and other allied health professionals. We are learning about service provision for Aged Care in the regions and the different challenges that social workers encounter.

The uncertainties that Covid brings and the limitation of resources in the regions, has highlighted the need to look after yourself before you can take care of the others.

The advice we would give to other students is to 'Stay curious and ask questions!'. When you are a student, it is an ideal time for you to explore and be open to learning. Asking questions is so important when collaborating with others as

well as engaging with clients."

About WACRH: The WA Centre for Rural Health of the University of Western Australia is one of 17 University Departments of Rural Health in Australia. The main office is based in Geraldton in the Midwest of Western Australia, with a satellite office based in Karratha in the Pilbara. It aims to improve rural, remote and Aboriginal health through research, education, student support and community service activities. For more information, visit: www.wacrh.uwa.edu.au.

Social work students Ulani Ho, Rachel Boon, Maggie Leung outside Gwoonwardu Mia Gascoyne Aboriginal Heritage and Cultural Centre in Carnaryon.



EDITION 60 - SEPTEMBER 2022

GOING, GOING GONE!!!







CORAL BAY AUCTION A RESOUNDING SUCCESS!

The community of Coral Bay recently held their Annual Coral Bay Auction with the proceeds of over \$20,000 going to RFDS and St John's Ambulance in Exmouth and Coral Bay.

The auction could not have gone ahead without the generous contributions from businesses in Coral Bay, Carnarvon and Exmouth. A very big thankyou to all the volunteers who helped make the night a great success and also a big thank you to all the bidders who dug deep. As can be seen from the photos, a fun night was held by all and looking forward to the 2023 Auction.

A special mention to Brian Saggers who ran the auction for the past 31 years and who has now retired.













EDITION 60 - SEPTEMBER 2022







RESTRICTED BURNING SEASON IS OVER

The Shire of Carnarvon's restricted burning season came to an end on the 30th April 2022. As of the 1st May 2022, you no longer need a permit to burn, however you are still required to exercise caution, manage smoke nuisance and ensure there are no plastics, chemicals, rubber, tyres or other materials that create black smoke when being burnt. Burning these materials releases toxic chemicals into the environment and can result in a penalty of up to \$5,000.

If you are unsure of what you can burn, please give Rangers a call on 99410019 and they will be happy to give you some advice.



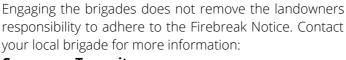
HAZARD REDUCTION - FIRE BRIGADE ASSISTANCE

With winter coming, this is the perfect opportunity for owners to do some hazard reduction work on their properties. This can be achieved by:

- Mowing, slashing and removing long dry grass or vegetation.
- Raking or utilizing machinery to remove leaf litter and dead vegetation.
- Controlled burning is an effective way to reduce available ground fuel, however controlled burning requires considerable experience in order to be carried out safely.



If you are not comfortable in conducting a burn yourself or would like to burn a larger area on your property, the local Volunteer Fire Brigades can assist with your burns for a fee, subject to volunteer availability. Please note that this service is available on land that you own or rent only, and does not include areas adjoining your property, including road verges. All funds raised through conducting burns on private property go directly towards supporting your local volunteer fire brigades.





Area, including Brown Range; Carnarvon Volunteer Fire and Rescue Service carnarvonvfrs@bigpond.com

For outside the townsite, including plantation areas; Gascoyne River Bush Fire Brigade gascoynevbfb@gmail.com



ALL FIRES OR LIFE THREATENING

EMERGENCIES 000 emergency.wa.gov.au

Gascoyne River Volunteer Bush Fire Brigade Captain

0428 135 505

Hospital 9941 0555

SES

132 500/9941 2121

Police 9941 7333/131 444

DFES Information Line 13 33 37

Community Emergency Services Manager

0448 081 637

Shire Office 9941 0000 Ranger Co-ordinator 0408 942 945

FIRE CONTROL OFFICERS
Chief Bush Fire Control

(BFCO) 0428 135 505

BFCO - Ranger Coordinator 0408 942 945



EDITION 60 - SEPTEMBER 2022





From September 1st, the Fire Danger Rating System will be reduced to four levels -

- Moderate,
- High,
- Extreme, and
- Catastrophic.

You will see the new system in action across the country - this means that whether you are at home or on the road, you will be able to recognise the same rating system.

The new fire danger rating system is designed to deliver more precise and timely information by utilising the latest science and community input.

There will be actions for each level, so you know what to do to protect your life, family and property. For more information on the ratings and messages, please see below

Supporting messages, including localised information, will clearly explain what community response is required at each level.

The AFDRS also introduces an 'off' or 'no rating' level (white strip under Moderate) for days where no proactive action is required. This does not mean that fires cannot happen, but that they are not likely to move or act in a threatening way.

MODERATE

Plan and prepare

HIGH

Be ready to act

EXTREME

Take action now to protect life and property

CATASTROPHIC

For your survival, leave bushfire risk areas

Name/Colour	Fire Behaviour Index Range	Suppression difficulty
MODERATE (Green)	12-23	Most bushfires in this category. Fires typically suppressed with direct, parallel or indirect attack.
HIGH (Yellow)	24-49	Initial attack success critical to prevent large fire development. Defensive suppression strategies.
EXTREME (Orange)	50-99	Defensive suppression strategies. High levels of threat to life/property. Safety of firefighters and community paramount.
CATASTROPHIC (Red)	100+	Unsafe for firefighters and community. Without initial attack success, likelihood of very large fire development is very high. High probability of loss of life and property.







PROTECT YOURSELF FROM MOSQUITOES

There is no cure or vaccine to protect against mosquito borne diseases acquired in Australia. The only way to prevent infection is to avoid being bitten. This can be done by -

- Covering up and wearing long, loose fitting, light coloured clothing, covering as much body as you can.
- When outdoors and mosquitoes are present, apply insect repellent containing DEET (diethyltoluamide) or picaridin evenly to exposed skin.
- Clean up making simple changes around your home can reduce mosquito breeding. Remove, empty or cover waterholding containers.



HANDY HINTS TO PROTECT YOU FROM MOSQUITOES

Maintain fly screens to keep mosquitoes out of your home

• Maintain fly screens on windows, doors, vents and chimneys. (Screens should be no coarser than 12 x 12 meshes per 25mm, or 1.2mm. Use an even coarser mesh if you wish to keep out other smaller biting insects, like sandflies.)

Use insect sprays and repellents around the home

Insect sprays and repellents can be used both inside and outside the house to kill mosquitoes. It is important to use these products according to directions on the bottle.

- Use 'knockdown' fly spray against visible mosquitoes in your home.
- Use plug-in mosquito "zappers" or vaporisers in enclosed verandahs. These should be switched off as soon as the area is no longer in use. Consider using insect repellent at the same time.
- Use mosquito-coils in outdoor areas. These should be supervised at all times. Consider using insect repellent at the same time.
- Target areas like spraying the shaded shrubbery near your home. Avoid spraying these products near fish ponds. Remember to read instructions about safe use of any insect sprays.
- If mosquitoes are particularly bad, consider using a long-acting surface spray in areas where mosquitoes like to rest.

Limited mosquitoes from breeding in your yard and garden

You are first in line to be bitten by mosquitoes that breed in your own yard and garden! Mosquitoes can breed even in the tiniest amounts of water. Remove stagnant water so mosquitoes can't breed\.

- Clean up your yard and remove anything where water can collect, such as unused pots and tyres.
- Cover or overturn trailers, wheelbarrows, boats, tools and children's playground toys to avoid water collection.
- Regularly clean gutters and drains so water runs freely.
- Mend leaking taps.
- Change pet drinking bowls, bird baths and vase waters at least once a week, and more regularly in very warm weather.
- Put sand around the base of pot plants.
- Keep swimming pools well maintained or empty or securely covered if not in use.
- Keep fish ponds tidy with minimal vegetation around the edges.
- Keep lawns and gardens trimmed back to reduce the areas where mosquitoes rest.

Check and maintain rainwater tanks and water storage vessels

- Water tanks must be completely sealed. Check lids, covers and inlet pipes for any gaps.
- Fit removable screen mesh to the outlet end of overflow pipes and to all inlets.
- Make sure any water collection containers have secure lids or screens.

EDITION 60 - SEPTEMBER 2022



DLACES TO VISIT

Carnarvon Heritage Precinct Lighthouse Keepers Cottage Carnarvon Space & Technology Museum Heritage Walk Trail
Carnarvon Library & Art Gallery
Lock Hospital Tragedy Memorial -Heritage Precinct
HMAS Sydney II Memorial & Wall of Remembrance - Fascine
HMAS Sydney II Memorial Cairn - Quobba Station
Gwoonwardu Mia - Aboriginal Heritage & Cultural Centre
Bibbawarra Artesian Bore
Blowholes Red Bluff and Gnaraloo Station Kennedy Ranges Visit Farm Gates for Fresh Fruit & Veg Chinaman's Pool Miaboolya Beach

New Beach/Bush Bay Historical Pioneer Cemetery

Rocky Pool Quobba Station - Humpback Whales Viewing

Carnarvon is the gateway to Australia's Ningaloo Coast and is very close in proximity to the Ningaloo Reef and World Heritage areas. Sitting on the edge of the mighty Gascoyne River delta, Carnarvon's tropical oasis is waiting for you to discover.

With an exceptional climate (average yearly temp of 26°C), and a vibrant and diverse community which offers exciting culinary delights, you need to come to Carnarvon and 'Catch a Taste of the Great Life'.

DIACES TO EAT

Bumbak's Preserves & Ice Creams Kingsford Bakery Norwesta Cafe **Port Hotel** Sunsets Cafe at One Mile Jetty Sails Restaurant - Best Western Hospitality Inn **Harbourside Cafe & Restaurant Gascoyne Growers Markets Gascoyne Bakery Chicken Treat BP Roadhouse Carnaryon Hotel** Schhappers Restaurant - Gateway Motel West Coast Fish & Chips **Gascoyne Cafe Fascine Coffee Lounge**

Morels Plantation

Coffee Cup Cafe

Pickles Point - Fresh Seafood

Old Post Office Cafe

WHAT ELSE CAN I DO

Helicopter and Scenic Tours 4WD Tours **History & Food Tours Walking Tours 4WD Tours** Fishing & Boating Snorkelling & Swimming Plantation Tours Check out Coral Bay Station Stays Outback Pathways - Self Drive Jubilee Hall(1887) - Arts & Crafts **Bush Bay (Camping)** Windsurfing & Kitesurfing at Pelican Point Windfest (January) Town Beach - Sunset & BBQ

Ten Mile Bridge (New and Old)

Carnarfin Fishing Comp (May) Carnarvon Speedway (March - September)

Motocross Twilight Food Markets - Gwoonwardu Mia (Fridays)

Gascoyne Food Festival (May-September) **Bird Watching** Surfing

Visit the Murals around Tow Gascoyne Dash (March-April) - Off Road Desert Race **Carnarvon Races**

l Festival (August/Septembe<u>r</u>)

For more detailed information please visit the Carnarvon Visitors Centre in Robinson Street or visit their website at www.carnarvon.org.au







ROAD CONDITION REPORTS

If you are unsure of road conditions and want to check before you travel visit the Main Roads WA website at https://travelmap.mainroads.wa.gov.au and check out the Travel Map. It provides up to date road incident and impact information.





Alerte

Incidents or issues on the road affecting access or safety. These include closures or changes due to flooding crashes, breakdowns, bushfires and alike.



Road closures

Information about road closures due to incidents or major planned roadworks. Road closures are shown as red lines on the map.



Roads open to specified vehicle types

Roads may only be open to certain types of vehicles. Full closure details including the vehicles able to access the road are provided in the alert.



Roads open with caution

Some roads may remain open however caution may be required to ensure the safety of all. For example, this includes tog incidents or minor flooding.



Traffic signal outages

We provide the location of those traffic lights that are blacked out to help you plan a safer trip.



Detours

information is provided for you to safely navigate around an incident or issue on the road.



Roadworks

Information about current or planned roadworks having the potential to cause delays to your trip.



Events

information about events having the potential to cause road closures or increased congestion in an area.



Rest areas and amenities

The location and details of places to stop during your trip are provided to help ensure a safer journey. Stopping places include parking, toilets and even picnic areas.



Google traffic

Powered by Google, this filter shows congestion across WA roads.



Clustering

Numbers are displayed in a green cluster on the map, indicating that there are multiple alerts in that location. Simply click on the icon to see more alerts in that area.



Alert list

A text-based list of this information is also provided. Filter by alert type, location or region and set your destination to see issues affecting your route.

EDITION 60 - SEPTEMBER 2022









A Celebration of Italian Heritage & Culture in Carnaryon 30 September - 2 October 2022

Program of Events

Friday 30th September

<u>6 - 10pm</u> Evening "Meet and Greet" at Era Plantation. Welcome speech, history and background of the Italians from the past 96 years.

Special Guest - Italian Consul

MC -Mr Vince Garreffa Entertainment provided by Mr Piano Accordion Man

Catering supplied, Bar available

Transport available to and from Era Plantation

Saturday 1st October

8-10.30am Growers markets

oam Unveiling of a special Mural

10.30am - 12.30pm Local landmarks and Plantation bus tours, identifying properties established by the Italians and visiting farms that are still being run by their descendants.

12.30pm - 2.30pm Catered Lunch under the Gumtrees at Bumbacks plantation

2.30pm - 4.30pm Carnarvon Space and Technology Museum

<u>брт - 11рт</u> Gala dinner at Bentwaters Plantation catered by Sophie Budd.

MC -Mr Vince Garreffa

Visual and Oral histories and Timeline of Italians arriving in Carnarvon

Various Guest speakers, Music and stories of times gone by and today.

Entertainment provided by Mr Piano Accordion Man and Rhythm N Groove Band

Bar available

Transport available to and from Bentwaters Plantation

Sunday 2nd October

<u>9am</u> Celebration mass at St Mary's Catholic Church

11.30 - 2.30 Catered Lunch at the Carnarvon Bowling Club followed by Bowls and Closing Speeches.

We hope you enjoy our celebration of Italian Heritage and Culture in Carnaryon!

EDITION 60 - SEPTEMBER 2022



WEDNESDAY NIGHT IS BINGO NIGHT

Join us each Wednesday evening at the Community and SeniorCitizens' Hall (cnr Olivia Tce. and George St.)

Doors open at 6pm.

Eyes Down 7pm.

Please be early to get your books, flyers and favourite table.

See the 'What's on in Carnarvon' or 'Carnarvon Notice Board' on Facebook for the weekly Jackpot prize.

Tea, coffee. cold drinks as well as a selection of munchies also available.





Carnarvon Craft Group

We invite you to join our friendly group, from 9.30 am. each Thursday at the Senior Citz. Hall (cnr. Olivia Tce.& George St.)

Share your handywork ideas or learn a new craft over a cuppa.

VISITORS ALWAYS WELCOME

Contact Sue 0408 904026; Gwen 9941 1930 or Jacqui 0433 911982 for more info

Looking for something different to do?

Join our friendly

Join our friendly

Join our friendly

senior

8.30am.

group at the 8.30am.

group at the Senior

8.30am.

group at the Senior

Tuesday.

Citz. each Tuesday.

Enjoy a game of pool, indoor bowls or a indoor of table games. variety of table

Entrance fee (members \$7, visitors \$8) includes morning tea and bottomless cups of tea and coffee.

A 2 course lunch is also available for an additional \$9



FDITION 60 - SEPTEMBER 2022



WA's regional domestic violence helpline moves to seven days a week. DVassist is now operating its specialist regional WA domestic violence helpline and web chat on weekends. It means trained counsellors who understand the unique challenges of life in regional, rural, and remote communities are available to provide information and support seven days a week from 10am to 10pm.









A free, confidential, statewide helpline for all West Australians experiencing mental health challenges.





Connect with Peer Pathways for a free and confidential chat



Together we can explore your health & wellbeing needs



Discover what local supports, information and resources are


We Can Help!

9am - 5pm Monday to Friday

helpline is not a crisis line. If you are currently experiencing distress please call Lifeline on 15 11 14.







EDITION 60 - SEPTEMBER 2022







Here's wishing you a pleasant flight.

Reservations/Flight Inquiries 13 17 13 www.rex.com.au







EDITION 60 - SEPTEMBER 2022



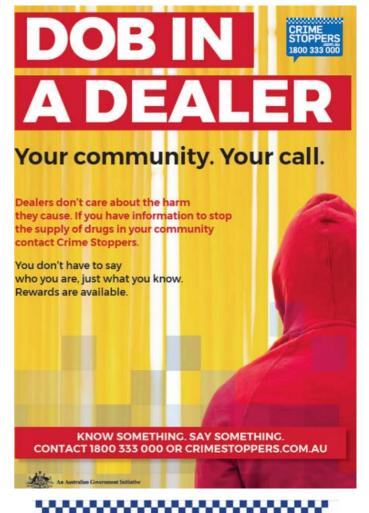




FOR ALL FIRES DIAL 000







Keeping kids in school

School-aged children
without a

Department of Education
Leave Pass

WILL NOT BE SERVED

during school hours













ABOUT THE REGIONAL AIRFARE ZONE CAP

The Regional Airfare Zone Cap is a partnership between the State Government and the airline industry. It allows WA regional residents access to capped airfares for personal travel on eligible routes to and from Perth, subject to seat availability. The State Government has committed funding of up to \$19.8 million over three years to 2025 to five airlines operating on eligible regional air routes.

ELIGIBILITY

Zone Cap fares are **only for regional residents of WA**, living outside of the Perth and Peel regions. Zone Cap fares must be booked as a return fare that departs and returns to the same regional destination.

LOCATIONS COVERED UNDER THE REGIONAL AIRFARE ZONE CAP

Airport	Airline	One-way cap price
Albany	Rex	\$199
Broome	Qantas & Virgin	\$299
Carnarvon*	Rex	\$199
Esperance	Rex	\$199
Exmouth (Learmonth)	Qantas	\$299
Geraldton	Qantas	\$199
Kalgoorlie	Qantas & Virgin	\$199
Karratha	Qantas & Virgin	\$299
Kununurra	Airnorth & Virgin	\$299
Laverton*	Skippers Aviation	\$199
Leonora*	Skippers Aviation	\$199
Meekatharra*	Skippers Aviation	\$199
Monkey Mia (Denham)*	Rex	\$199
Mount Magnet*	Skippers Aviation	\$199
Newman	Qantas & Virgin	\$299
Paraburdoo	Qantas	\$299
Port Hedland	Qantas & Virgin	\$299
Wiluna*	Skippers Aviation	\$199

^{*}Air services on these routes may not be direct to Perth, however they are regulated air routes and still eligible for the Zone Cap fare. All terms and condition are available at faregowa.gov.au

ACCESSING ZONE CAP FARE TICKETS

Customers can access the Zone Cap fares through the relevant airlines' respective resident fare and loyalty programs.



Bookings can be made directly with the airlines or your travel agent.

For more information go to farego.wa.gov.au

EDITION 60 - SEPTEMBER 2022





MARKETS

EVERY SATURDAY, MAY - OCTOBER 8AM - 11.30AM







FRESH FRUIT & VEGSTABLES - BANGSLAND MEATS - COFFEE - BREAKFAST - GOAT PIES
LOCAL PRESERVES - JUICES - HOMEMADE CAKES - JEWELLERY - LOCAL PHOTOGRAPHY - SCOKS - CANDLES
WOOD & METAL WORK - PLANTS - LOCAL ART - CROCHET & EMBROIDERT - COSMETICS - CLOTHING - KIDS ACTIVITIES

Every Saturday morning from May to October the Carnarvon town centre comes alive with the Gascoyne Growers' Markets. A visit to the markets makes it very clear why the Gascoyne has the well-earned reputation of being the "salad bowl of WA", with a surprisingly diverse range of fruit and vegetables, lush tropical fruits, rangeland meets, and seafood on offer. Fill your basket then grab a coffee and some breakfast, listen to the buskers, or browse through the adjacent Arts and Craft market. The Markets are proudly plastic bag free, so please remember to BYO bag.









North West Central District By-election

Important enrolment information

The electoral rolls will close at 6pm on 17 August 2022.

In Australia, you must enrol and vote if you're an Australian citizen aged 18 or over. If you are not enrolled, you cannot have your say on who represents you about issues that are important to you and your community. It's important to keep your enrolment details up-to-date.

You can use a computer or smart phone to enrol to vote or update your details (address, change of name, etc) online at aec.gov.au. You will need proof of ID - a drivers licence, passport or someone already on the electoral roll who can confirm who you are.

Please visit our website for further information at elections.wa.gov.au/NWCentralBy-Election, or email NWCbyelection@waec.wa.gov.au





Acknowledgement of Country: The Western Australian Electoral Commission acknowledges the Traditional Owners of the lands on which our electoral activities take place. We pay our respects to Elders past, present and emerging.





North West Central District By-election

Important early vote (by post) information

How do I apply for a postal vote?

To save time, you can apply for a postal vote online at - elections.wa.gov.au/oes#/pva/19

Alternatively, you can can use this form and return it by post:

Western Australian Electoral Commission Postal vote Reply paid 85010 Perth WA 6841

Or by email: scan and email your signed form to postalvote@waec.wa.gov.au

Your applications must reach us by 6pm on Wednesday the 14th of September 2022. Late applications cannot be accepted.

For further information,

Email: NWCbyelection@waec.wa.gov.au or postalvote@waec.wa.gov.au

Website: elections.wa.gov.au/NWCentralBy-Election





Acknowledgement of Country: The Western Australian Electoral Commission acknowledges the Traditional Owners of the lands on which our electoral activities take place. We pay our respects to Elders past, present and emerging.







Nyamal are proud partners of





"LET'S TALK" BASKETBALL CARNIVAL This is a smoke & alcohol free event

24TH -25TH SEPT 2022 CARNARVON FESTIVAL GROUNDS



INCLUDING A YOUTH 3X3

Team registrations are to be submitted no later than 9th September 2022 \$1000 cash prize -Grandfinal winners \$100 registration fee





Contact: Sahneemah Moncrieff 0448 432 472 & Kelly Capewell 0437 784 641 for further information



THIS EVENT IS TO RAISE
AWARENESS FOR
SMOKING, MENTAL
HEALTH AND SUICIDE
Proud sponsors of this event





















ROAD CONDITION REPORTS

If you are unsure of road conditions and want to check before you travel visit the Main Roads WA website at https://travelmap.mainroads.wa.gov.au and check out the Travel Map. It provides up to date road incident and impact information.





Alerte

Incidents or issues on the road affecting access or safety. These include closures or changes due to flooding crashes, breakdowns, bushfires and alike.



Road closures

Information about road closures due to incidents or major planned roadworks. Road closures are shown as red lines on the map.



Roads open to specified vehicle types

Roads may only be open to certain types of vehicles. Full closure details including the vehicles able to access the road are provided in the alert.



Roads open with caution

Some roads may remain open however caution may be required to ensure the safety of all. For example, this includes tog incidents or minor flooding.



Traffic signal outages

We provide the location of those traffic lights that are blacked out to help you plan a safer trip.



Detours

information is provided for you to safely navigate around an incident or issue on the road.



Roadworks

information about current or planned roadworks having the potential to cause delays to your trip.



Events

information about events having the potential to cause road closures or increased congestion in an area.



Rest areas and amenities

The location and details of places to stop during your trip are provided to help ensure a safer journey. Stopping places include parking, toilets and even picnic areas.



Google traffic

Powered by Google, this filter shows congestion across WA roads.



Clustering

Numbers are displayed in a green cluster on the map, indicating that there are multiple alerts in that location. Simply click on the icon to see more alerts in that area.



Alert list

A text-based list of this information is also provided. Filter by alert type, location or region and set your destination to see issues affecting your route.

What's on at the Movies

EDITION 60 - SEPTEMBER 2022













STANDARD TICKET PRICE APPLIES FOR NON-DRINKERS



PG











catch a 1351e of the great life

Adults \$16.50 Concession \$12.50 Student \$12.50 4 - 12 * \$10.50 Under 4 * Free

WE NEED YOUR HELP VOLUNTEER TODA


VOLUNTEERS WILL RECEIVE A FREE MOVIE AND

CALL US ON 9941 1146




Welcome











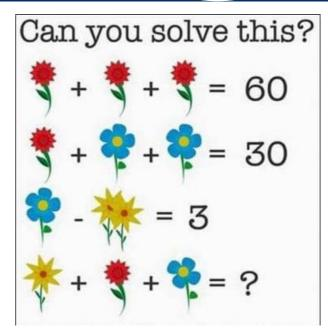
Chill Out Corner

EDITION 60 - SEPTEMBER 2022





"My winter fat is gone. Now I have spring rolls"



Butterfly

```
QFV
                                      IMU
HXRABD
                                   EPOQVH
KEEFQBKA
                                FLUTTERH
CODMWENTI
                               EDHGLNALS
                   HMB
HQNYZNAWEP
                  NSGGE
                              YXDIDLENGT
ERNZEMZVAUU
                            XAQDJPSNPAN
                EGOMAAZ
 VYTEAZZFPO
                 TWVNVKB
                            FCEWAS
 JNNEC
                                TVEC
       TARAKB
                 ANDHNFS
                           UGUM
 AUVRZNDLSQESMDHNXNGUBWV
 J N D K V H A S Q M E O S E N E S P H Y L
                            FRE
                                T
AMNRTFRJINL
              XHMXLRCAHXK
                            SY
                               EOS
 G P J R V E O R Y Z S C B Z M F L O W E R S G L
NZSMAJNWPTFOHWT
                   TDJDGFHTOMLQNTMWLH
     J U D K O S O B R W Q X L A N N U H S H K Q W U G L E C
   WIECSMZBPYFLUXEFHCHFAZZXUHJG
      UZRILXKSDHQDLNSELLFDAMMG
     QPWAJWZFAOYRYYMNFVWWSTOAZX
       CLPFYCLXASJGORBGRGUZKMZYT
        LLJINIGBYBRNTIANXWMHBUIB
  WVZNKIYWXWSZBVZSAQIIIEIPWOKPPR
  XZYNTPURTEOUQDOCRFWLELKXPQIQUW
  BBESNRAGQLYDZETMCTWBKPKGYDNJVC
 T Z G O A B E L F G K U T Y B V L H K H W Q F R D R L W C G N O
 I O G L O L T B O G Q M D X N P S G O E S T R A W H F T F N X L
 NKBQJBAFXCT
                  ARKZPE
                            EGFCIPDTGML
  UANOACLG
                               CYMVJLAF
                   WDSD
    TBRX
                     I M
                                   LUPV
```

ADULT ANTENNA BUTTERFLY CATERPILLAR CHRYSALIS EGGS FLOWERS FLUTTER FLY GARDEN LARVA MILKWEED MONARCH MOTH NECTAR PLANTS

PUPA STRAW WINGS



SIGN UP FOR E-RATES

What is e-Rates:

E-Rates is a digital copy of your rates invoice that is emailed directly to your nominated email address, replacing the traditional print version.

What are the benefits of e-Rates:

- Have your rates invoice sent direct to your email address.
- No delays from postage.
- Save the environmental and financial cost of printing and postage.
- Digital record that you can easily access in the future.

Things to be aware of before you sign up:

By submitting this application, you are cancelling the delivery of a paper account and authorising an electronic copy to be sent to the nominated email address.

- Only one email address per assessment can be provided to receive this service.
- If you change your email address, please complete the form here.
- If you wish to cancel this service and revert back to a paper copy version, contact the Shire by email, in person at 3 Francis Street, or go to the Shire website & complete the online form.

Terms & Conditions:

- You agree to receive your rate notice by email and understand that a paper document will not be sent.
- You confirm you are the registered owner of the property address shown below.
- All future rate notices will be in the form of a PDF attachment to an email sent to the email address nominated by you.
- If you own more than one property, you will need to register separately for each property. Separate email
 notifications will be issued matching the number of registrations received.
- You must advise any other person to whom paper rate notices are currently being sent that they will no longer receive paper rate notices as a result of your request. Council will not provide this notification.
- You must regularly check your nominated email address for rate notices.
- You agree that rate notices are deemed served when it reaches your internet service provider, whether or not you have opened or read the email.
- An "out of office" or "delivery failure" notification will not be considered an undeliverable rate notice.
- 9. You agree that you will retain the rate notice information yourself electronically or by printing it.
- 10. Any updates or changes to details will need to be submitted in writing to the Shire.
- 11. You can withdraw your request for email delivery of your rate notice at any time.

Before you submit your form check you have the following information:

- · Reference number (Note: You can find this information on your latest rate notice).
- Name (to who the rate notice is addressed)
- Property address

Make sure you are authorised:

- You will need to be either the property owner or managing agent*
- If there are multiple owners, only one email address will receive the rate notice. It is your responsibility to
 advise any additional owners that the rate notice will be sent to the nominated email address, and a paper
 notice will no longer be sent.

*Please note: the managing agent will need to submit an authorisation document.



APPLICATION FOR E-RATES

Property Owners Full Name:
Property Address:
Assessment Number:
Email Address:
Postal Address:
Contact Number:
Please return this form:
Email: shire@carnarvon.wa.gov.au
Email: rates@carnarvon.wa.gov.au
Postal: Po Box 459
Carnarvon WA 6701 or drop into 3 Francis Street, Carnarvon
I agree to notify the Shire if the email address changes from the existing email address provided in this form.
□ _{Yes}
l understand that a hard (paper) copy will not be posted out to me.
□ Yes
I confirm that I have read and accept the terms and conditions of the E-Rates service.
□ _{Yes}

Andrea Selvey

CHIEF EXECUTIVE OFFICER

CARNARVON MOTORCYCLE CLUB INC SurRon LBX 2022 Electric Bike 1st Prize Valued at \$6,500

Valued at \$2,500 PS5TM Console & Gaming Pack*

*Picture for illustration purposes. Gaming pack may vary due to availability of stock

Permit Number: LS218439822

https://www.raffletix.com.au?ref=3sgxf



Help support the Carnarvon Motorcycle Club by purchasing a raffle ticket! Raffle will be drawn at the club on Sunday 2 October 2022.

To purchase tickets visit our click the url or scan this QR Code



\$25 PERET